Stafford Park Shopping Center

209 STAFFORD PARK BLVD. MANAHAWKIN, NJ 08050







Available Spaces

20,443 SF to be built

Property Highlights

- Ranked #1 Most Visited Shopping Center in the local market*
- 400,000-square-foot power center is multi-anchored by Costco, Target and Dick's Sporting Goods with strong co-tenancy that create powerful synergies.
- 3.9 million visits per year* a 20.5% increase over the past three years
- Situated on the Jersey Shore in southern Ocean County; proximate to Garden State Parkway Exit 63 and Route 72
- The True Trade Area shows that 185,713 makes up for 80% of the visits to the center $\!\!\!^*$
- A 6-minute drive to Long Beach Island (summer population 100,000, including part-time residents and tourists)
- Well-maintained retail component of mixed-use development featuring 780 luxury apartments

Retailers



Average Daily Traffic 56,915 Route 72 18,215 Stafford Park Boulevard 30,574 Garden State Parkway Southbound

Demographics






Source: sitesusa.com

INCREASES IN SUMMER

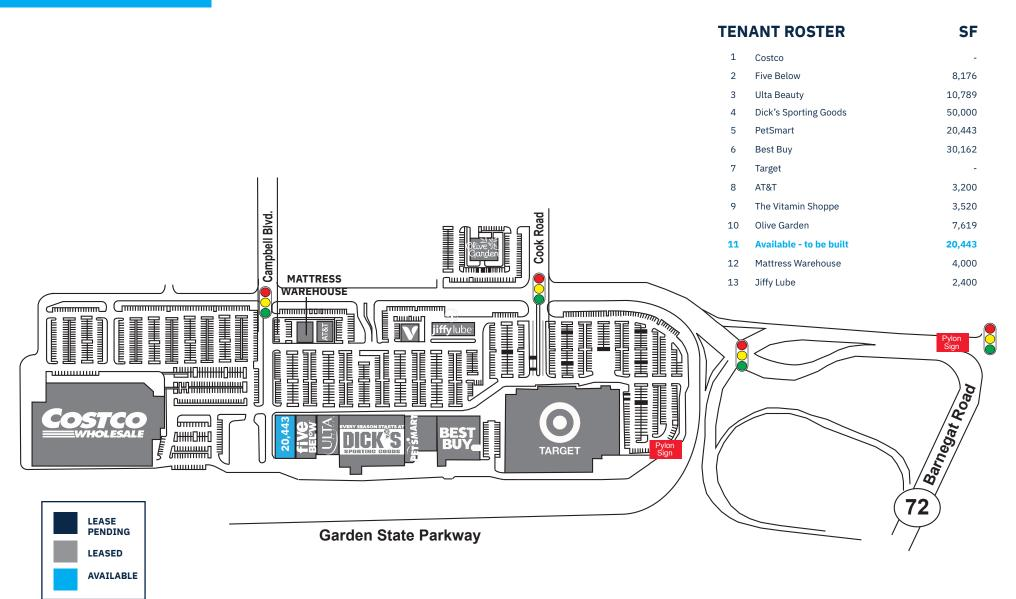




Stafford Park Shopping Center

209 STAFFORD PARK BLVD. MANAHAWKIN, NJ 08050

SITE PLAN



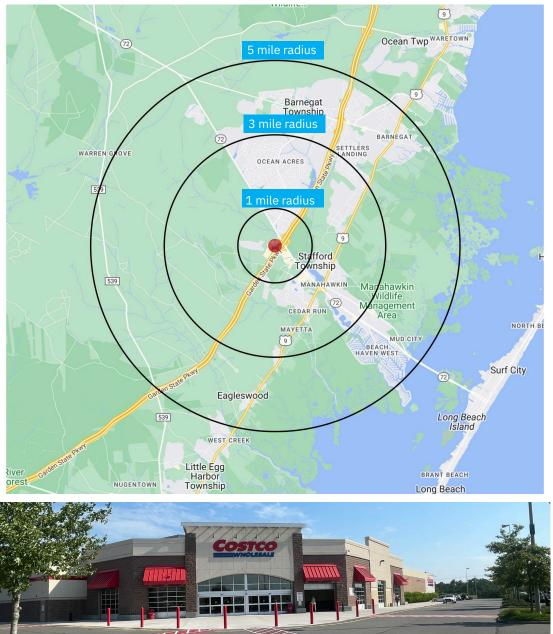
LEVIN MANAGEME

DEMOGRAPHICS

2010-2020 Census, 2024 Estimates	1 mile radius	3 mile radius	5 mile radius
Population	3,509	29,251	57,958
Households	1,186	10,202	21,532
Average Household Income	\$141,527	\$135,759	\$127,549
Projected Average Household Income (2028)	\$149,251	\$142,725	\$128,749
Median Household Income	\$110,483	\$98,719	\$97,869
Total Businesses	185	938	1,521
Total Employees	2,295	7,375	10,891
Daytime Population	2,793	10,009	15,674
Total Annual Household Expenditure	\$107.9 M	\$894.13 M	\$1.8 B
HH Income \$200K or more	259	1,477	3,078
College Degree + (Bachelor Degree or Higher)	1,034	7,065	14,549

Source: sitesusa.com





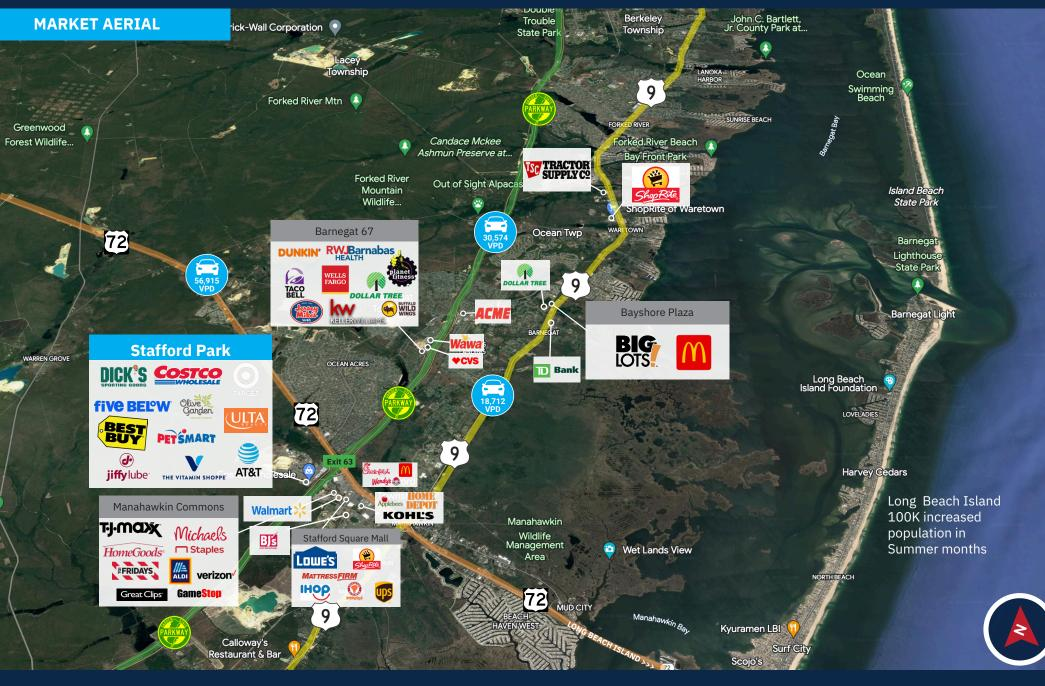




Stafford Park Shopping Center

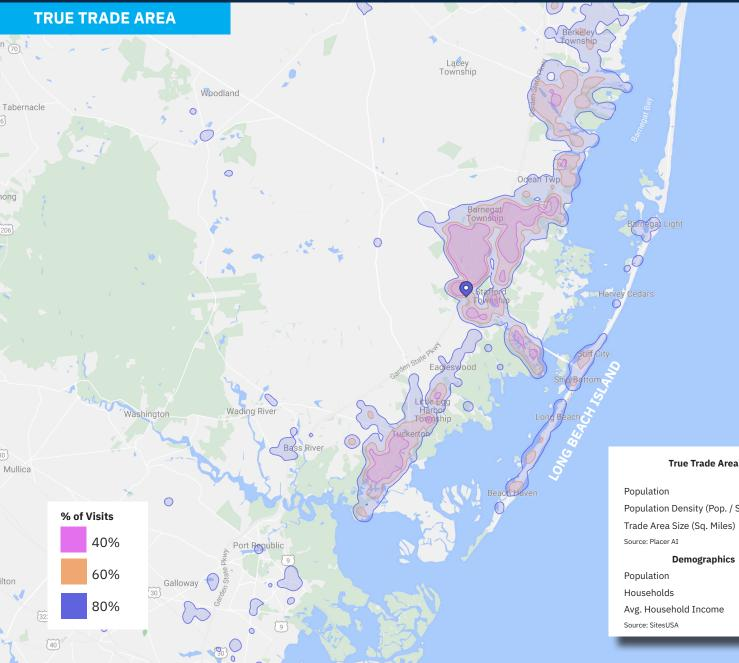
209 STAFFORD PARK BLVD. MANAHAWKIN, NJ 08050





Christian Marolakos | 908.755.2401 ext.225 | cmarolakos@levinmgt.com





The Trade Area	Traffic	Traffic	Traffic
Population	40,176	87,021	185,713
Population Density (Pop. / Sq. Miles	2,612	1,301	701
Trade Area Size (Sq. Miles)	15.38	66.9	264.8
Source: Placer AI			
Demographics	1 Mile	3 Miles	5 Miles
Population	3,297	28,205	52,972
Households	1,225	10,605	20,782
Avg. Household Income	\$130,583	\$127,178	\$127,266
Source: SitesUSA			

400

20%

CONTACT EXCLUSIVE AGENT

CHRISTIAN MAROLAKOS

Leasing & Investment Sales t. 908.755.2401 ext.225 m. 973.342.0948

t. 908.755.2401 ext.225 m. 973.342.0948 cmarolakos@levinmgt.com



Main Office 975 US Highway 22 North Plainfield, NJ 07060 800.488.0768 levinmgt.com | 70 YEARS

All information is furnished without any warranty, representation or agreement and is subject to errors, omissions, changes or withdrawal without notice. The reader is responsible for verifying any information. Licensed Real Estate Broker.